

7Romengan Thomas

MADE IN U.S.A.

DESNERAU DEPARTMENT

CATALOG NO. 4550L 1/5

Form BC 126 June 1954 3965

BROADCASTING STATION LICENSE RECORD

Call letters ... KHAR

Station location Anchorage, Alaska

SOURDOUGH BROADCASTERS, INC. (BAPL 2-23-62 EFF:5-1-62) Name of licensee^XWILLIS R. HARPEL tr/as SOURDOUGH BROADCASTERS

.27 Mi. NW of Intersection of Klatt Road & Hill Top Drive, Anchorage, Al. (P3/24 x S.W.intersection Seward Hwy. & 39th St., Anchorage, Alaska (BP 8-5-63 Anchorage, Alaska Transmitter location 0.25 mi. SE of inters, of Seward Hwy, and O'malley Rd. 7 mi. S. off

3900 SEWARD HIGHWAY, ANCHORAGE, ALASKA (P3-24-80)

9950/ XSame as Transmitter (BL-11-2-64) X 0.25 ml. SE of intersection of Seward Hwy. & O'Malley Rd. 7 ml. S. of/ Main studio location X To be determined, Anchorage, Alaska (BP 9-7-60)

CONSTRUCTION PERMIT AND LICENSE RECORD

	Appl.	Date			Time	Period
	No.	Issued	Freq.		Div.	From- To-
			and the second			No. of the second second
-	INCOL	0.0.60	5001	Char.		11 7 5 7 61
BP.	-12575	9-7-60	590kc	JKW	U adopat at	11-7 5-7-61 ation (Cond'1).
-	DOFT					assign Call
BP.	-12575	10-17-60	Letters		23137 00	and the second
RV	P-9168	11-21-60			2525) to	Chille de /studio
	(2)	11-21-00				(COLLINS_21E)
-	-8266	6-16-61	590kc	the second se	the state of the s	6-16 2-1-63
						thorized a new
		Standard				S. MASSING STREET
BP	-15,208	12-19-61	590kc	5kw		2-19- 8-19-62
	-		tall new	transmi	tter (RCA	BTA-5T)
101	APL-258	2-23-62	Voluntar	y assign	ment of c	onstruction
	EFF:	5-1-62	permit a	nd licer	ise to Sou	rdough
			Broadcas			
		5-17-62) which auth.
			installa		a new tra	the second se
			590kc			5-17-62,2-1-63
		1-30-63	the second s	the state of the second se	the later was supported by the second s	N ON RENEWAL
				the second se	CONSIDERAT	
	BR-3965	3-15-63	Renewal	of lice	nse	3-15 2-1-66
В	P-15,925	8-5-63	590kc	5kw	and the second se	0-5 4-5-64
			the second s		ground sy	stem, studio
		loc and	establis	n nc.		
	BL-10,64	8 11-2-64	590kc	Skw	U L	1-2 2-1-66
			Lic to a	over CP	BP-15,925	which auth
		and the second				ngs in gr-
				the second se	Doint Ser	
	BR-3965	1-21-66	RENE	WAL OF	ICENSE	as T. Loc).
		0.00.47	FOOles	5kw	U 5	-28 11-28-67
	BP-17629	3-28-67	ke chang	es in an		em (increase
E.C.		height)		ALC: NOT THE		
	BZ-6325	2-27-67				ng power by
	(1)		direct n	eas. of	antenna po	wer
12						States and states
						The second s

Form BC 126 #2 June 1954

BROADCASTING STATION LICENSE RECORD

Date first licensed

Call lettersK.H.A.B.

Station location

Name of licensee See Card #1

Transmitter location

Main studio location _____

CONSTRUCTION PERMIT AND LICENSE RECORD

Real Property lies and the second					
Appl.	Date			Time	Period
No.	Issued	Freq.	Power	Div.	From To
BP-18033	2-28-68	590kc	5kw	U	-28 10-28-68
and the second	CP to rep		ired CP	BP-17,629	
BTC-5563	3-8-68	Involunt	and the owner where the party of the local division of the local d		ontrol of lic.
BP-18416	1-14-69	590kc	5kw	U	9-14-69
-	CP to re			rmit BP-1	
BR-3965(L)	1-31-69	The second value of the se	And in case of the local division of the loc	nse & NDE	2-1-72
BL-12,403L	7-17-69	Lic. for			
BTC-597	12-3-69	Voluntar	TC NO	T CONSUMPL	TED
BR-3965(S)	2-16-72	RENEW 590kc	AL & NDE 5kw DA &	A N.	2-1-75
EBSA	5-25-72			Contraction of the local division of the loc	
BR-3965(L)	8-26-75		RENEWAL		2-1-78
BR-3965	1-27-78	(S) REN	OF_LIC.		2-1-81
BP-781113A	3-24-80	590kc	5kw DA	Y & NIGHT	3-24-81
		CP to ch	g. TL,SL	,RC.	
BMP-810324	AU 6-4-8	MP (BP	-781113	T)	
(1)			t. of th		11-15-81
	Contraction of the				
and the second second					
				and the second second	
The second se					
and the second second					
And Designed					
and the second second					A CONTRACT
				1. Sec. 9. 10	
- Contraction of the					
12000000000					
and the second second					Constant of the second
Contraction of the local division of the loc	and the second se	State of the second second			

	FORM BC-121 Aug. 1955 NameWILL (P.C	IS R. HARPE		Call ttersNEW	KHAR
	File No.	Dated	Application for	Nature	1on Date
B	P-12,575 lec'd iled	11-12-58 11-17-58 11-17-58	Construction permit for a new standard broadcast station to be operated on: Frequency - 590kc Power - 5kw Hours of operation - Unlimited Trans. location - Intersection of WW Street and Scenie Way Anchorage, Alaska Studio location - To be determined. Anchorage, Alaska Atty Welch, Mott & Morgan Engr J.B. Hatfield, Seattle, Wasn.	shall be for minim radiation harmonics spurious (particula occurring	of radio freq. and other missions
1	AMENDED Rec'd & File	5-2-59 5-14-59	Amended to change antenna-transmitter locatio North-of-Ferest-Park-Country-Club on West-side of-Railroad, Anchorage, Alaska		
	AMENDMENT R & F	6-22-60 6-24-60	AMENDED to change antenna-trans. location to 0.25 miles S.F. of inters. of Seward Hwy. and O'Malley Road; 7 miles south of Anchorage, Ala make changes in ground system.	ska;	



	LIS R. HARP RDOUGH BROA	EL, tr/as DCASTERS	Call tters ner	KHAR
File No.	Dated	Application for	Nature	Date
BP-12,575 Rec'd Filed Amended 5-2- Rec'd & Filed		See WILLIS R. HARPEL	GRANTED	9-7-60
Rec'd Filed	10-13-60	Modification of construction permit (EP-12,57) which auth. a new standard broadcast station) to chg. type trans. (Collins Radio 21-E) & specify studio location as .25 ml. S.E. of inters. of Seward Hwy. and O'Malley Rd., Anchorage, Aleska. (Same as trans. loc.) Engr: J.E. Hatfield, Seattle, Wash.	GRANTED	11-21-60
BL-8266 Rec'd . Filed	12-21-60 12-27-60 12-27-60	License to cover construction permit (BP-12,57) as modified), which authorized a new Standard Broadcast Station	RANTED	6-16-61
		Welch, Mott & Morgan, Attys.		

FORM BC-121 Aug. 1955

3

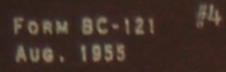
APPLICATION RECORD - BROADCASTING

Call

Letters

Name Willis R. Harpel, tr/as Sourdough Broadcasters Anchorage, Alaska

File No.	Dated	Application for	Act Nature	Date
BP-15208 R&F	11-5-61 11-15-61	CP to install new transmitter (RCA BTA-5T).	GRANTED	12-19-61
BP-15,234 Rec'd Filed	11-20-61 12-7-61 12-7-61	CP to change freq. from 590kc to 640kc; increase power from 5kw to 50kw; install directional antenna system (DA-N); install new transmitter (RCA-BTA-50H) and change antenna-transmitter-studio location from 0.25mi. SE of intersection of Seward Hwy. and 0'Malley Rd., 7 mi. South of Anchorage, Alaska to .4 mile North of Intersection of Johns & Klatt Eds., 7 miles South of Anchorage, Alaska	DISMISSED Request	6-3-63 of applicant.
AMENDMENT R & F	5-8-62 5-10-62	Atty. Welch, Mott and Morgan Eng. J. B. Hatfield, Seattle, Wash. AMENDED to change name to "Sourdough Broad- casters, Inc." (BAPL-258 gr 2-23-62) P.C.C. WASHINGTON. D. C.		



APPLICATION RECORD - BROADCASTING

Call Letters KHAR

Name XWILLIS R. HARPEL tr/as SOURDOUGE BROADCASTERS

File No.	Dated	Application for	Nature	tion Date
BAPL-258 Rec'd Filed	2-2-62 2-5-62 2-5-62	Voluntary assignment of construction permit and license to Sourdough Broadcasters, Inc.	and the second sec	2-23-62 5-1-62
BL-9135 R. & F. AMENDMENT R & F	2-9-62 2-12-62 5-8-62 5-10-62	Lie to cover CP(BP-15,208) which auth. installation of a new transmitter. AMENDED to change name to "Sourdough Broad- casters, Inc."(BAPL-258 gr 2-23-62)	GRANTED	5-17-62
BTC- Rec'd	8-9-62 9-10-62	Voluntary sale of stock of licensee corporation from Willis R. Harpel to Frank F. Carroll, Jack D. Fife and Patricia E. Harpel.		9-12-62 ry to be filed
BR-3965 Rec'd & Filed	10-30-62 11-2-62	Renewal of License	GRANTED	3-15-63
		F.G.C WASHINSTON, D. G.		

FORM BC-121 Aug. 1955

APPLICATION RECORD - BROADCASTING

Call LettersK.H.A.R

Name Sourdough Broadcasters, Inc. Anchorage, Alaska

			Act	ion
File No.	Dated	Application for	Nature	Date
BP-15,925 R. & F.		CP to change antenna-transmitter location fro 0.25 mi. SE of inters. of Seward Hwy. and O'Malley Rd., 7 mi. S. of Anchorage, Alaska, to S.W. of inters. of Seward Hwy & East 39th Ave., Anchorage, Alaska; make changes in ground system, (operating on 590kc, 5kw, Unl.) change studio location to To be determined, Anchorage, Alaska & operate trans. by remote control from studio location.	GRANTED	8-5-63
EL-10,648 R. & F.	2-25-64 2-28-64	Lic to cover CP(EP-15,925) which auth chg ant-trans loo; make chgs in gr-spatem; chg studio loc(specify Main Studio Loc & RC Point SAME as T. Loc).	GRANTED	17-2-64
		P.C.C WASHINGTON. D. C.		

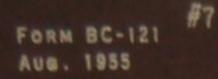
FORM BC-121 AUG. 1955

SOUDDOUGH BROADCASTERS, THC

#6 APPLICATION RECORD - BROADCASTING

Call Letters KHAR

Name	Anchorage,	Alaska		
File No.	Dated	Application for	Act Nature	10n Date
BR-3965 R & F	10-21-65 11-1-65	Renewal of license Atty- <u>Haley</u> , Bader & Potts	GRANTED	1-21-66
BP-17,629 Rec'd FFFED BZ-6325 R & F	1-23-67 1-27-67 1-27-67 1-27-67 1-27-67 1-27-67 1-27-67 1-27-67 1-27-67 1-27-67 1-27-67 1-27-67 1-27-67 1-27-67 1-27-67 1-27-67 1-27-67 1-27-67 1-27-67	CP TO MAKE CHANGES IN antenna system (increase height) Atty. <u>Haley</u> , Bader & Potts (Michael H.Bader) Engr: J.B. Hatfield, Seattle, Wash. Auth. determine operating power by direct measu ement of antenna power. Lois Siegel, Atty.		3-28-67
BP-18,033 R. & F. FEB 2 0 198	2-1-68 2-5-68 8 R	CP to replace expired permit BP-17,629 which auth. changes in antenna system (increase height). atty-Haley, Bader & Potts EQUESTS WAIVER OF SEC. 1.534	GRANTED	2-28-68

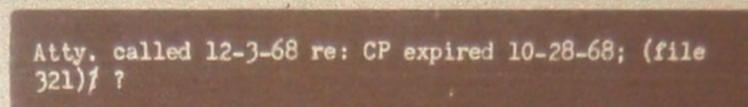


APPLICATION RECORD - BROADCASTING

(590kc) Call Letters

Name SOURDOUGH BROADEASTERS, INC. Anchorage, Alaska

			Act	lion
File No.	Dated	Application for	Nature	Date
BTC -5563	2-12-68	Involuntary transfer of control of lic. corp	GRANTED	3-8-68
R&F	2-14-68	from Willis R. Harpel to Mrs. Patricia E.		
(Form 316)		Harpel, Executrix of the Estate of Willis R.		
	·	Harpel, Deceased		
FEB 2 9 196	8	Atty - Haley, Bader & Potts		
BR-3965	10-15-68	Renewal of license	GRANTED	1-31-69
RGF	11-4-68	AMENDED 1-13-69 re: Programming		
#469961 \$75. PRESS DEC	11-4-68	Atty. Micheal H. Bader		
PP-18.416	12-5-68	CP to replace expired permit PP-18,033/which		
Rec'd	12-12-68	auth. changes in antenna system (incr. height)	GRANTED	1-14-69
#177788 \$30		Req for waiver of Sec. 1.534(b) filed 12-26-68		
Filed	12-26-68	Red TOL Marver of Sec. 1.324(0) IITed 12-50-00		
JAN 7 19				
		F. G. G WASHINGYON, D. G.		



590ke

FORM BC-121 #8 Aug. 1955

APPLICATION RECORD - BROADCASTING

Call Letters K H A R

Name SOURDOUGH BROADCASTERS, INC. Anchorage, Alaska 99501

File No.	Dated	Application for	Nature	Date
BTC-5917	4-7-69	Vol. transfer of control of lic. corp. from	GRAINOT	constitution after
R & F	4-10-69	Mrs. Fatricia E. Harpel, Executrix of the Esta	the Lake	29-70
FEE FD:8105 -		of Willis R. Harpel, Deceased, to James W.Y.W	ping)	-1-10
REFUND \$30 no		Joe L. Hayes, Frank E. Nyman, Charles W.Tryck	•	
PALSO SEE: KI	5-14-69	George Ding Yuen Woo, Asa L. Martin, A Joint Venture, dba Alaska-Hawaii Radio		
APR 1 8 1955		venture, doa Alaska-Mawall veldito		1/
		Atty - Haley, Bader & Potts (L. Segal)		1
AMENDMENT	5-20-69	Re: AGREEMENT Re: Employees & birth of Patricia E.Harpel Re: "One to a Customer Rule" & Agreement.	,	1
AMENDMENT	6-25-69	Re: "One to a Customer Rule" & Agreement. Re: Programming		
BL-12,403	675769	Lic. (BP-18,416 as reinstated) for changes.	GRANTED	7-17-69
Rec'd	6/16/69			
\$523393 \$30				
Filed	6/19/69			
PT	6/27/69	Atty: Lois P. Siegel		
301	1969			
		P. C. C WASHINGTON, D. G.		

BTC-5917 AMENDED 10-3-69. Additional Financing data. AMENDED 10-9-69. to show new General Manager. #9

.

APPLICATION RECORD - BROADCAST

Letters K H A R

590 kc

¥.

Name SOURDOUGH BROADCASTERS, INC. ANCHORAGE, ALASKA

			Act	tion
File No.	Dated	Application for	Nature	Date
BR#3965	10-8-71	RENEWAL OF LICENSE	GRANTED	2-16-72
R&F	11-3-71	Lois P. Siegel, Atty. (Hader, Bader & Potts)	UNANTED	2-10-72
PN Recd.		AMENDED 11-16-71 re: engineering statement	1	
PRESS		AMENDED 2-4-72 re: programming; emp. policy		
BR-3965	9-9-74	RENEWAL OF LICENSE	GRANTED	8-26-75
R&F	10-1-74	Wm.J.Potts, Jr. Atty.	Ciuntalas	0-20-75
PN Recd.	"	AMENDED 2-11-75 re: EEO		Real Property in
PRESS	OCT 1 8 1974			
BR-3965	9-10-77	RENEWAL OF LICENSE		
R & F	9-23-77			
P.N.	9-23-77	Atty. Michael H. Bader (Haley, Bader & Potts	0	
PRESS			GRANTED	1-27-78
	OCT 2 6 19	····		
		F.C.C. WARMINGTON D.C.		

F.G.G. . WASHINGTON, D. C.

#10

. .

Form BC-121 May 1976

APPLICATION RECORD - BROADCASTING

Call LettersK.H.A.R

590KHz.

Name	SOURDOUGH BROADCASTERS, INC.
	ANCHORAGE, ALASKA

			Action	
File No.	Dated	Application for	Nature	Date
BP781113AT		CP to change TL to: 0.27 Miles N.E. of the	GRANTEL	3-24-80
FRESS		Intersection of Klatt Rd. and Hill Top Drive		
J	AN 26 1979	Anchorage, Alaska; chg. SL & RC to: 3900	THE SECOND	
		Old Seward Highway, Anchorage, Alaska.		
		MAJOR ENVIRONMENTAL ACTION UNDER SECTION		
		1.1305 OF THE COMMISSION'S RULES.		
		61° 07' 12" 149° 53' 43"		
BR-801001UN		RENEWAL OF LICENSE	lon	1-26-81
PRESS OCT	3 1 1980		~	1-24-01
		Atty. Michael H. Bader		
BMP-810324AU	10	MP(BP-781113AT) for extension of time to:	GRANTED:	6-4-81
PRESS:	(0)	(FOR CHANGES)	TO:	11-15-81
A	AY 26 1881	Atty - Richard M. Reehl		
C. C. C. C. C. C. C.		The officer of the temporter		
Saund and the				
		P.C.C WASHINGTON, D. C.		

About the History Cards ...

History Cards were first used by the Department of Commerce to keep track of applications filed by, and changes to, the earliest AM broadcast stations in the early 1920s. The records were subsequently transferred to the Federal Radio Commission in 1927, and after that to the Federal Communications Commission when that agency was created in 1934. These cards gradually grew into a large card file. History Cards remained in use until the creation of the first computerized database in 1980 to track broadcast applications, the Broadcast Application Processing System (BAPS). However, the Commission did not transfer the data from the History Cards to the new system. Instead, it retained the History Cards in their original form -3'' by 5'' filing cards - for reference.

In 1999, the Commission moved to a new location (445 12th Street SW), and also at that time created the successor database to BAPS, the Consolidated DataBase System (CDBS). The History Cards were transferred to microfiche by a contractor (only one set is known to exist), and the original paper cards were destroyed. The History Cards were stored on the microfiche as negative images, like those you see above. Generally, they have been left as negatives as those are often easier to read.

History Cards contain very brief entries and notes about station facilities, applications, and ownership. They are not, and never were intended to be, a comprehensive record of a station's operations. Nevertheless, they can be useful to help determine, for example, when a station first went on the air and its call letters at that time. History Card comments were generally typed onto the cards, and thus some records will show more faintly or with more smudging than others, depending on the quality of typewriter and ribbon then used. Occasional handwritten comments, corrections, and strikeouts may also be found. Cards may be incomplete, missing, or occasionally out of sequence.

The History Cards are presented here as they were copied to microfiche, to preserve this record for public use, and with the hope that they will be of value to future researchers of radio station history.

